

Verification of Multi-Models for an Extreme Event over Egypt in January 2010

Amira S. Ibrahim^{1*}, Tarek Sayad², Endalkachew Bekele³ and Zeinab Salah¹

¹ Meteorological Authority, Cairo, Egypt

- ² Astronomy and Meteorology Department Al Azhar University, Cairo, Egypt
- ³ National Oceanic and Atmospheric Administration, Washington, America

*Corresponding Author: Amiraebrahim93@yahoo.com Received: March 9, 2018; Accepted: May 15, 2018

Abstract

This case study represents a heavy rainfall event over Egypt. This event is in January17, 2010. Although the event occur in winter season, its impact was very unusual for the winter season. In this study attempt was made to perform diagnostic and prognostic analysis of the event. It was found out that the 2010 event was due to interaction between tropical and mid-latitude systems. In general, the ECMWF (European Center for Medium Range Weather Forecasts) model among the global models and WRF (Weather Research and Forecasting Model) model with the BM (Betts–Miller) convection scheme from the regional models performed better in predicting the characteristics of the event.

Keywords: Flash floods; WRF model; Global models

1. Introduction

Extreme events and their impacts and disasters are very important today to evaluate their risks and find their root causes, and therefore use early warning to avoid their effects. About half of environmental disasters, and over two-thirds of disaster deaths, are weather and climate caused (Moawad, 2013).

Flash floods are considered to be one of the worst weather related natural disasters. They are dangerous because they are sudden and are difficult to forecast, following of heavy rain. Floods cause about one third of all deaths, one third of all injuries from natural disaster (Askew, 1997). Egypt is located in the northeastern part of Africa. It has shorelines with both the Mediterranean Sea and the Red Sea. It is characterized by arid to semiarid climate. Egypt has four seasons, summer, autumn, winter and spring. The climate in the winter season (December – February) is cold and moist (rainy).

The northern coast of Egypt obtains rainfall mainly in winter (December, January and February). The largest rainfall amounts (annual total larger than 250mm) were existed in Alexandria and Matruh during the last decades (Hafez and Hasanean, 2000). In 1970, most of the northern regions received about 20% of the normal rainfall, while years in the 1980s received rainfall totals reached 150% in Matruh. In 1960's Alexandria and Port Said received nearly 200% of average precipitation (Hafez and Hasanean, 2000).

Alexandria on the northern coast receives total annual rainfall averages of 196mm. at Cairo, average annual rainfall has reduced to 25mm and southwards it reduces to only 5mm at Hurghada on the Red Sea coast and less than 2mm at Aswan in Upper Egypt. In interior regions of Egypt several years may not obtain any significant rain. Previous research shows proof that the severity of flash flooding over Egypt has in fact increased in recent years (EEAA-MSEA, 2010). In January 2010, heavy rain exceeding 80 mm/day, caused the worst flash-floods in Egypt since 1994 (Attaher and Medany, 2010). The floods affected the Sinai Peninsula, the Red Sea coast and the Aswan city in the southern part of the country.

Rainfall in Egypt is limited to a narrow area along northern coast where Mediterranean lows hardly invade the northern coast. While average annual rainfall along the northern coast

can reach 200mm, rainfall amount decreases significantly in interior regions of Egypt, where Cairo receives 10mm of rain yearly. On January 17, 2010, a deep mid-tropospheric low with its unusual southward extension interacted with tropical systems. This interaction drawing with it lots of equatorial moisture, and mixing it with mid-latitude cold air aloft, resulted in widespread extreme rainfall and strong thunderstorms in the eastern half of the interior region of Egypt. The amount of rain as well such kind of interactive weather system was unusual for this time of the year in the region.

Attempt is made to perform diagnostic and prognostic analysis on this extreme rainfall event.

The study area is Egypt (Longitudes 24° to 38° and Latitude 21° to 33°). In order to obtain useful information, the domain was extended in all directions (Longitudes 08° to 60° and Latitudes 15° to 50°).

2. Data

Daily accumulated rainfall for January, 17 2010 was obtained from CPC Unified Gauge and CPC/RFE rainfall observation.

GDAS data (1°X1°) was downloaded from the NOAA/NOMADS the diagnostic analysis. Forecast models data (ECMWF, NCEP and UKMET) were downloaded from the ECMWF/TIGGE website. The resolution of these models vary from 0.28°X0.28° to 1°X1°. The 00Z cycle and 30-hr forecast was used for rainfall verification analysis, while 36hr forecast was used for verifying weather systems. The ensembles forecast system data was also used for forecast verification with ECMWF (50 ensembles), NCEP (20 ensembles) and UKMET (23 ensembles).

In addition to the global models, WRF model with Kain-Fritsch, Betts-Miller and non-Convective schemes were used in the diagnostic studies. The resolution for the WRF model is 10km, with 00z cycle, 30hr forecast and GFS initial and boundary conditions.

3. Objective of the Study

The general objective of this study is to perform a diagnostic and prognostic study on the high impact weather of January 17, 2010.

To verify the best global model and best scheme for WRF model in forecasting these study.

4. Results and Discussion

4.1 Diagnosis of the Events

The rainfall event January 17, 2010 resulted in unusually above average rainfall over Egypt. Many regions were affected by these excess rainfall, with the bigger impact observed over the Sinai and southern regions.

Rainfall

As shown on figure 1, the rainfall associated with the January 17, 2010 event covers most of Sinai region, with maximum amount of 10mm/day and extending along some areas across the Red Sea coast according to unified gauge (top-left panel), while according to CPC/RFE the maximum rainfall over Sinai exceeds 25 mm/day, with some areas in the southern part receiving rainfall with 5mm/day and above (top-right panel).

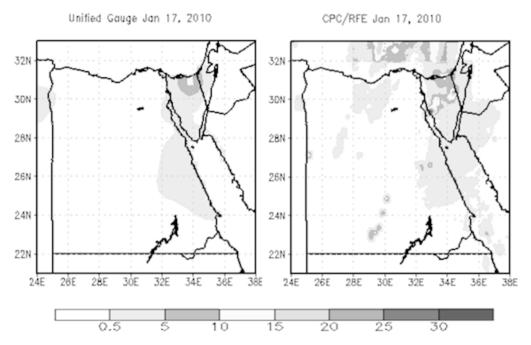


Figure 1. Unified Guage and CPC/RFE Jan 17, 2010

4.2 Mean Sea Level Pressure (MSLP)

The GDAS MSLP analysis for January 17, 2010 (figure 2) shows lower value of 1012mb during 00Z and 06Z with localized circular low

over eastern Libya. During 12Z, the low pressure extended between southern and northern Egypt, while during 18Z the circulation shifted towards eastern Sinai.

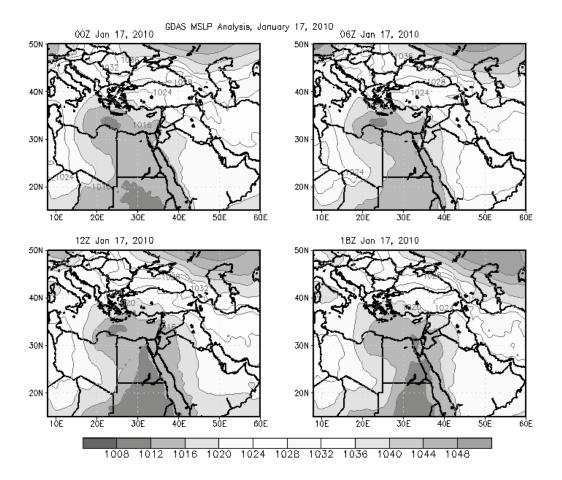


Figure 2. GDAS Mean Sea Level Pressure Analysis: January 17, 2010

4.3 500 mb Circulation

At 500mb a combination of geopotential low of 5560GPM and strong southerly wind

prevailed over western Egypt at 00Z, while shifting to the east at 18Z (figure 3).

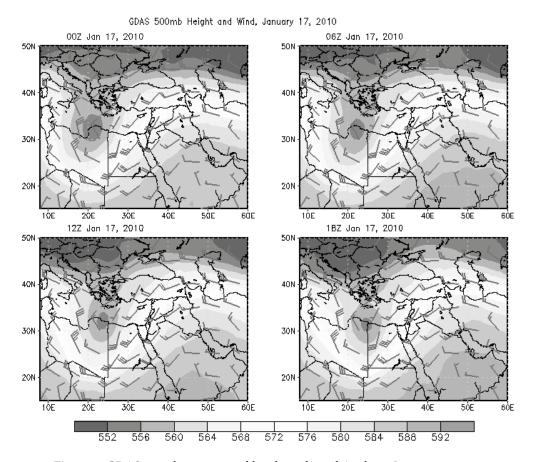


Figure 3. GDAS 500mb geopotential height and wind Analysis: January 17, 2010

4.4 Forecast verification

4.4.1 Global Models

All global models predict heavy rainfall especially over Sinai (figure 4).

4.4.2 WRF Model Forecast Verification

The WRF model forecast with the KF(Kain Fretch) convection scheme for January 17, 2010

shows maximum rainfall of 30mm/day covering much of northeastern regions and extending to the south. According to WRF model with the BM (Betts Miller) convection scheme shows maximum rainfall of 30 mm/day over Sinai, western coast of the Red Sea and parts of the northern region. According to WRF model with no convection scheme shows maximum rainfall over northeastern Egypt (figure 5).

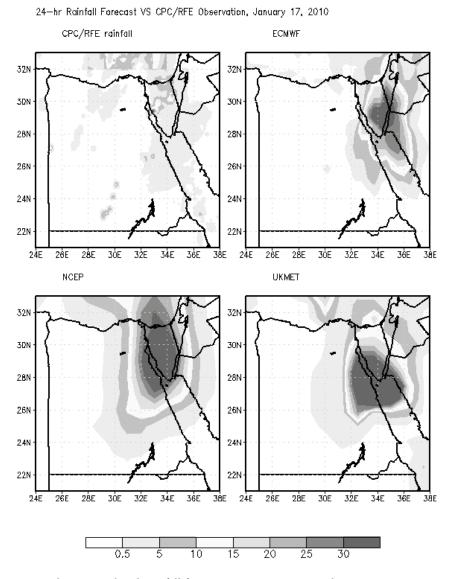


Figure 4. 24-hr accumulated rainfall forecast against CPC/RFE observation: January 17, 2010

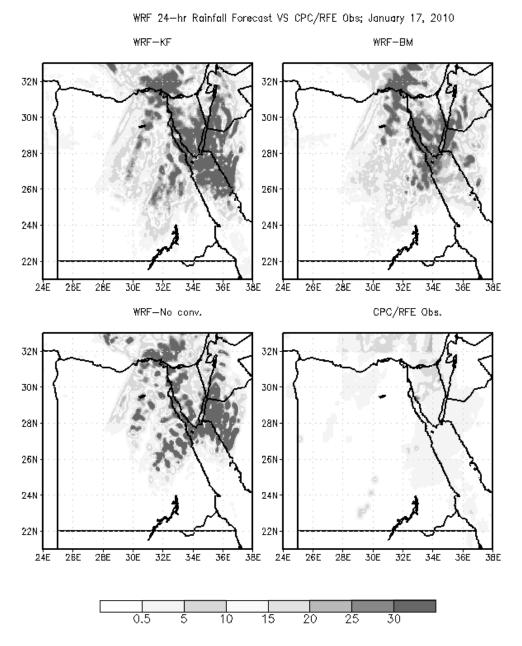


Figure 5. WRF model with different convection schemes VS CPC/RFE observation: January 17, 2010

4.4.3 Multi-model Ensemble Mean

On January 17, 2010, the multi-model ensemble mean for ECMWF, NCEP & UKMET ensemble systems shows maximum rainfall value of 30 mm/day over southern Sinai (figure 6).

4.4.4 Probabilistic Rainfall Forecast

The ECMWF ensemble probability forecast for 10mm/day threshold shows 90% probability over eastern and southern Sinai. According to the NCEP ensemble systems, the 90% probability covers Sinai and northwester coast along the Red Sea. The UKMET ensemble systems for 10 mm threshold show the 90% probability to cover southern Sinai and northwestern coast along the Red Sea (figure 7).

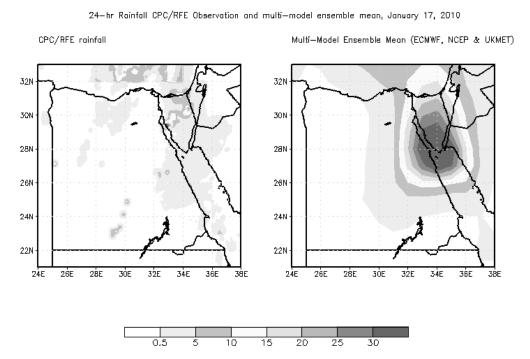


Figure 6. 24-hr accumulated multi-model ensemble mean rainfall forecast (ECMWF, NCEP and UKMET) VS CPC/RFE observation: January 17, 2010

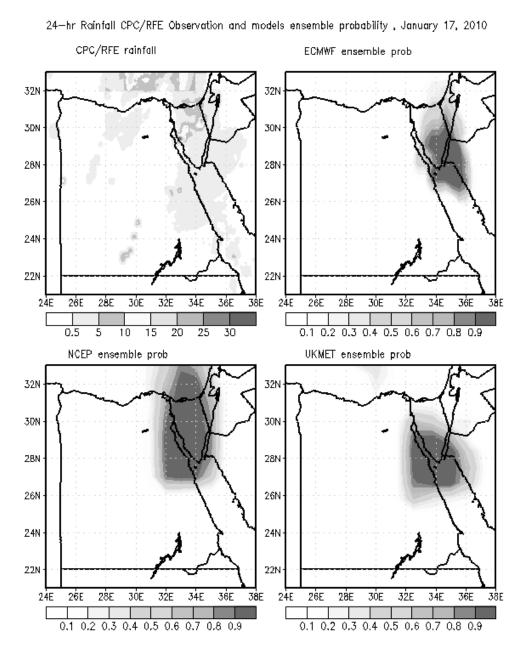


Figure 7. Probability of 24-hr accumulated rainfall forecast for 10mm/day threshold VS CPC/ RFE observation: January 17, 2010

4.4.5 Mean Sea Level Forecast Verification

According to NCEP model, the low pressure extends more to the coast of Mediterranean Sea

with minimum value of 1012mb. According to both ECMWF and UKMET models the low pressure tends to extend to the north (figure 8).

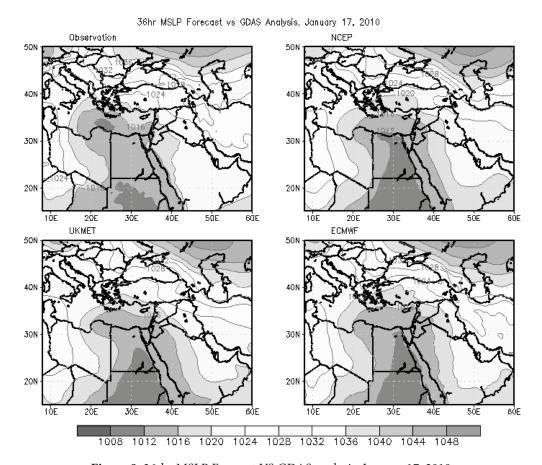


Figure 8. 36-hr MSLP Forecast VS GDAS analysis: January 17, 2010

4.4.6 500 mb Forecast Verification

The ECMWF model forecast shows a very

good resemblance with GDAS analysis, while the UKMET and NCEP models show weaker system (figure 9).

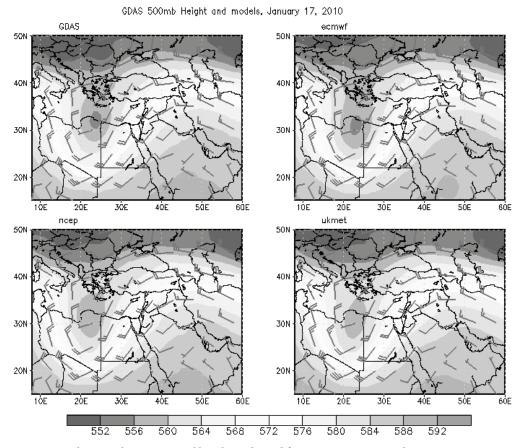


Figure 9. 36-hr 500mb geopotential height and wind forecast VS GDAS analysis: January 17, 2010

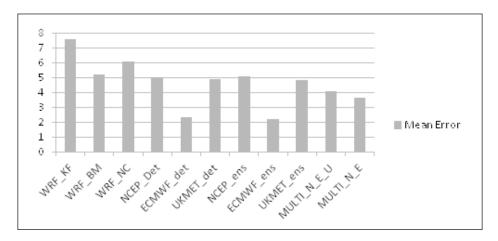


Figure 10. Inter-comparison of forecast models with respect to mean error: January 17, 2010

4.5 Verification Statistics for Rainfall Forecasts

Mean Error (Bias)

In general, the mean error for January 17, 2010 shows that WRF model with the BM convection scheme and ECMWF Global model (ECMWF_det) gave the lowest error (and positive). On January 17, 2010, the ECMWF ensemble means (ECMWF_ens) and multi-model forecast NCEP and ECMWF (MULTI_N_E) gave the lowest error. (figure 10)

5. Conclusions and Recommendations

5.1 Conclusions

The causes for the January 17, 2010 event are an interaction between tropical and midlatitude systems across Egypt.

The ECMWF model from the global deterministic and ensemble systems and the WRF model with the BM convection scheme from the regional models performed better in predicting rainfall and weather systems for both events.

5.2 Recommendations

Finding the best global model and the best scheme can help issuing early warning of flash flood.

Forecasting of heavy rainfall is essential in order to safeguard the casualties and loss of property.

Early warning can give people enough time to escape and protect their animals or take action.

Acknowledgements

I am deeply indebted to Mr. Endalkachew Bekele for his encouragement, support, assistance and supervision.

References

Askew AJ. water in the international decade for natural disaster reduction . Destructive Water. Water-Caused Natural Disasters. their Abatement and Control (Proceedings of the Conference held at Anaheim, California, June 1996). IAHS Publ. .1997; no. 239.

Attaher SM, Medany MA, Elgindy A . Feasibility of some adaptation measures of on-farm irrigation in Egypt under water scarcity conditions. Options Mediterranean's. 2010; 95, 307-312.

EEAA. Egypt. Egypt second national communication under the United Nations Framework Convention on Climate Change. Cairo, Egypt. Egyptian Environmental Affairs Agency. Ministry of State for Environmental Affairs. 2010.

Hafez YY, Hasanean HM. ICEHM.Cairo University. Egypt. September. 2000; page 175-186.

Moawad.BM .Analysis of the flash flood occurred on 18 January 2010 in wadi El Arish,Egypt (a case study).Geomatics. Natural Hazards and Risk. 2013;Vol. 4, No. 3.